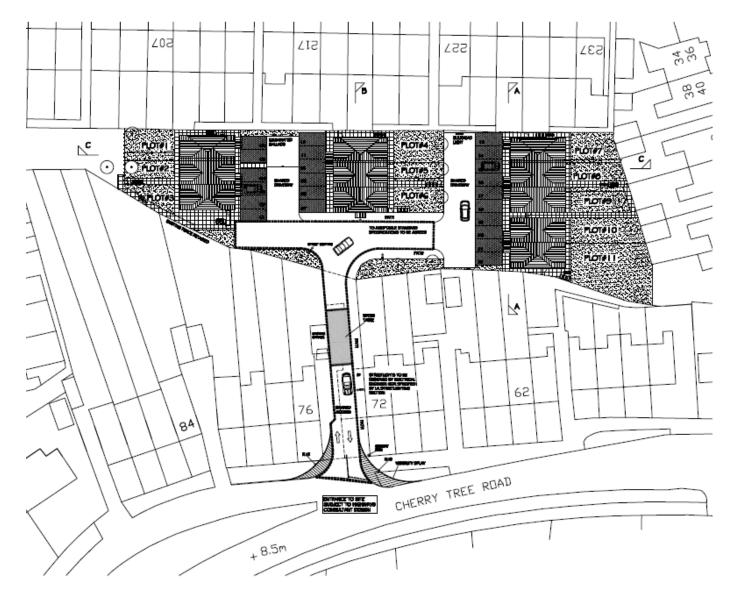
22/0042 - Plans

Location Plan



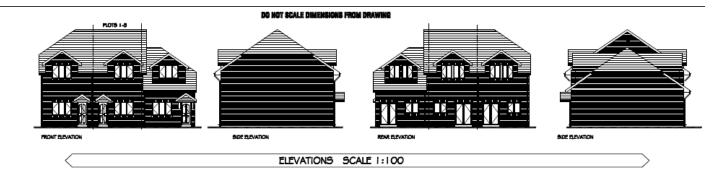
Appendix 4(a)

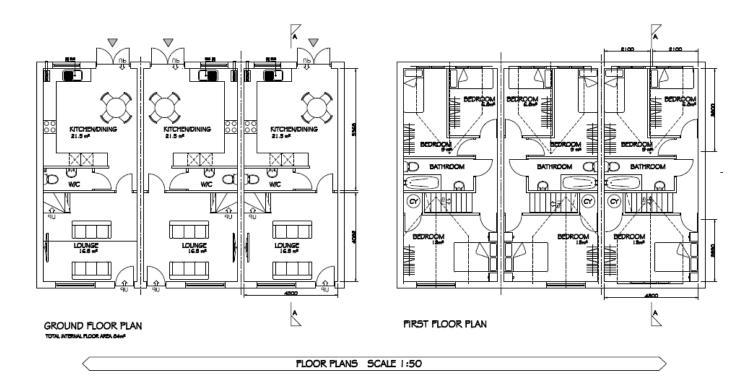
Proposed Site Layout



Appendix 4(a)

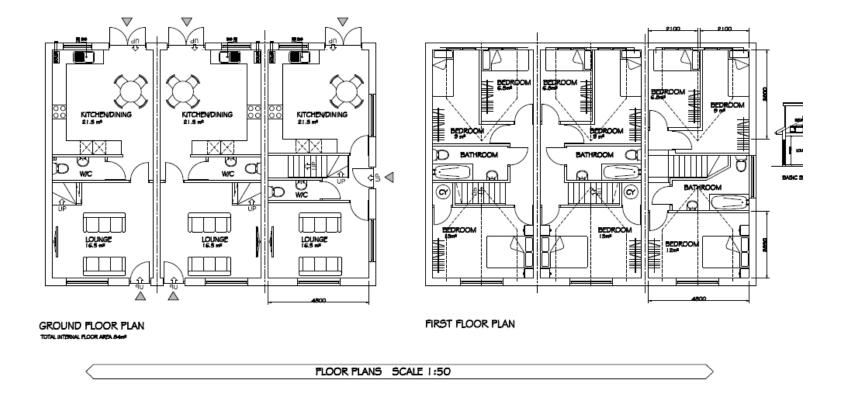
Proposed House Types

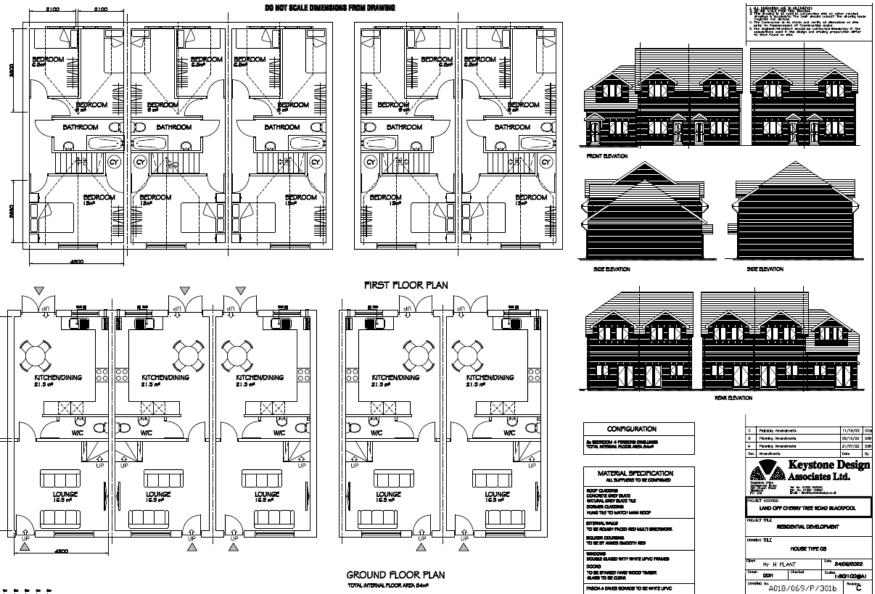






ELEVATIONS SCALE 1:100





RAINWATER GOODS TO BE BLACK UPVC

The droping & contents are the property of Revenue Design Assoc (Minister of Association of the solds of any part there of Arthque



Photographs of Site

Note that site has been cleared since these photographs were taken.

Aerial view of site



View across site to west showing backs of houses on Newhouse Road on the right

Properties on Cherry Tree Road backing on to the site



Appendix 4(a)